

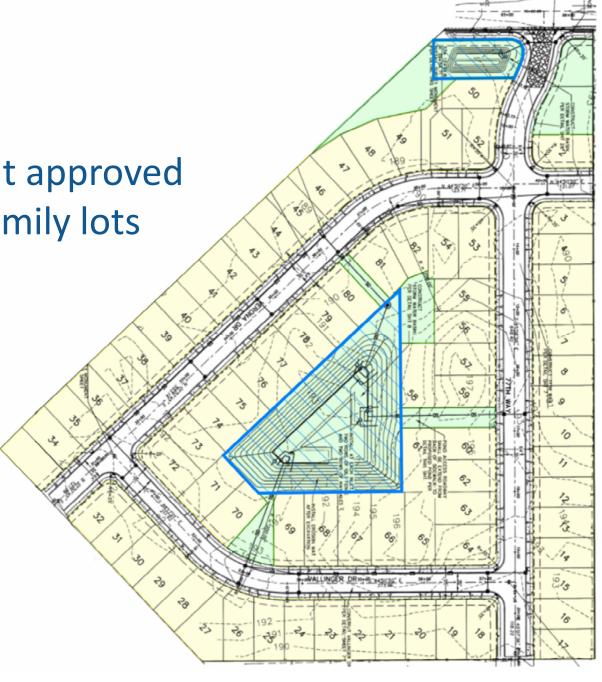
Sienna 1 Preliminary Plat





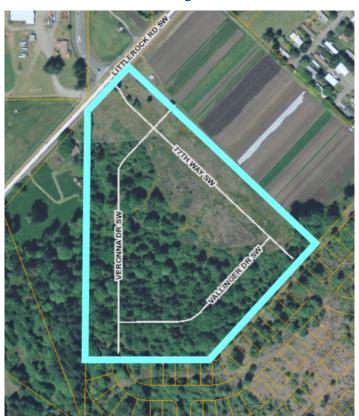
January 2006 -

Preliminary plat approved for 82 single-family lots





- 2006 Land cleared and graded
- 2008 Project on hold for design changes, recession



2006 Aerial Photo



2009 Aerial Photo

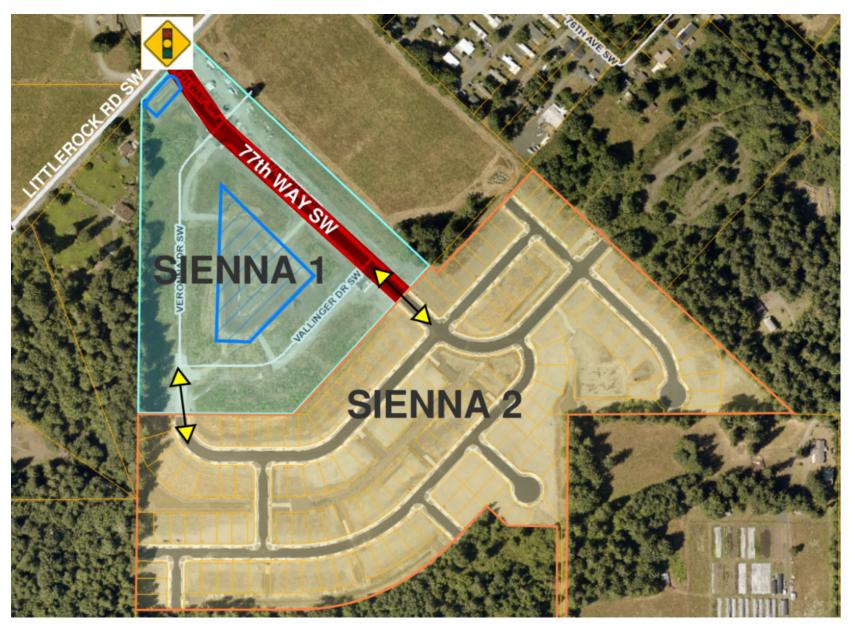


- 2012-2016 Project restarts. Roads graded, gravity sewer and regional sewer pump station constructed. Financial partner backs out.
- July 2016 Preliminary Plat extension requested
- October 2016 County determined presence of Mazama Pocket Gopher habitat due to site being cleared and inactivity
- January 2017 Preliminary Plat expired



- July 2022 New preliminary plat application
- December 2023 Preliminary Plat and Variance Public Hearing

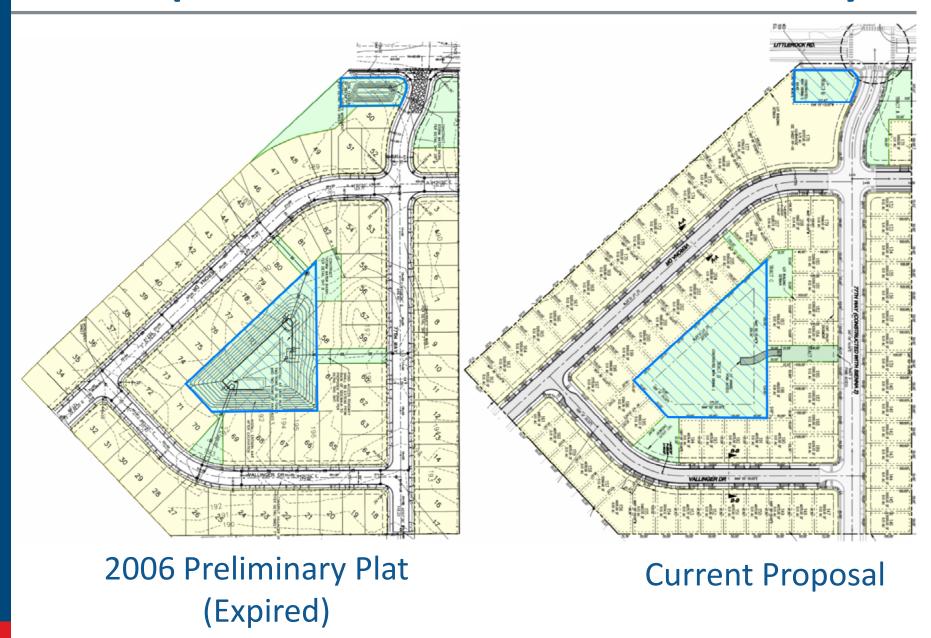




Sienna 1 - December 2023



Development Standards – Use and Density





Development Standards – Use and Density

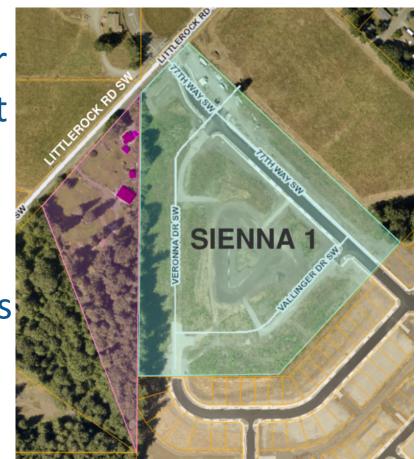
	Code	Proposed
Zoning District	Single-Family Medium Density Residential (SFM)	
Density	6-9 units/acre*	6.43 units/acre
	*Development over 8 units/acre requires a transfer of development rights	
Number of Lots	Minimum: 74 lots Maximum: 111 lots	77 single-family lots 1 community lot
Lot Size	Minimum: 4,000 sq.ft.	4,874 – 7,049 sq.ft.
Lot Width	Minimum: 50 feet	50 feet
Open Space	Minimum: 1.62 acres (10% of site)	2.4 acres
Tree Tract	Minimum: 0.81 acres (5% of site)	0.81 acres



Incompatible Use Buffer Variance Request

TCC 22.47.050.H – Incompatible Uses

- 30-ft wide vegetated buffer if residential subdivision lot is < 50% of existing contiguous residential lot.
- Allows a combination of plantings or design features to create a sight-obscuring buffer from adjacent properties.





Incompatible Use Buffer Variance Request





Incompatible Use Buffer Variance Request

Type 2 Landscaping – Visual Separation Buffer

- 8 feet wide
- mix of deciduous and evergreen trees, shrubs, and groundcover
- 1 tree every 25 linear ft



LOT TREE
CARPINUS CAROLINIANA / AMERICAN HORNBEAM
QUERCUS PHELLOS / WILLOW OAK
TILIA CORDATA 'GREENSPIRE' / GREENSPIRE LITTLELEAF LINDEN



EVERGREEN ACCENT TREE
CALOCEDRUS DECURRENS / INCENSE CEDAR
CRYPTOMERIA JAPONICA 'BLACK DRAGON' / BLACK DRAGON JAPANESE CEDAR
PINUS FLEXILIS 'VANDERWOLF'S PYRAMID' / VANDERWOLF'S PYRAMID PINE
PSEUDOTSUGA MENZIESII / DOUGLAS FIR





Public Comments

Incompatible Use Buffer Variance

- Increase the buffer to 52 feet to create a greenbelt with a park-like setting
- 2) Conflicts with location of storm pond

Traffic

- 3) Forgo traffic impact fees in lieu of a roundabout
- 4) Vehicular and pedestrian safety for Black Hills High School



Thank you!



8-foot Buffer vs. 30-foot Buffer

