

Figure 24 Woodard Creek Sub-watershed

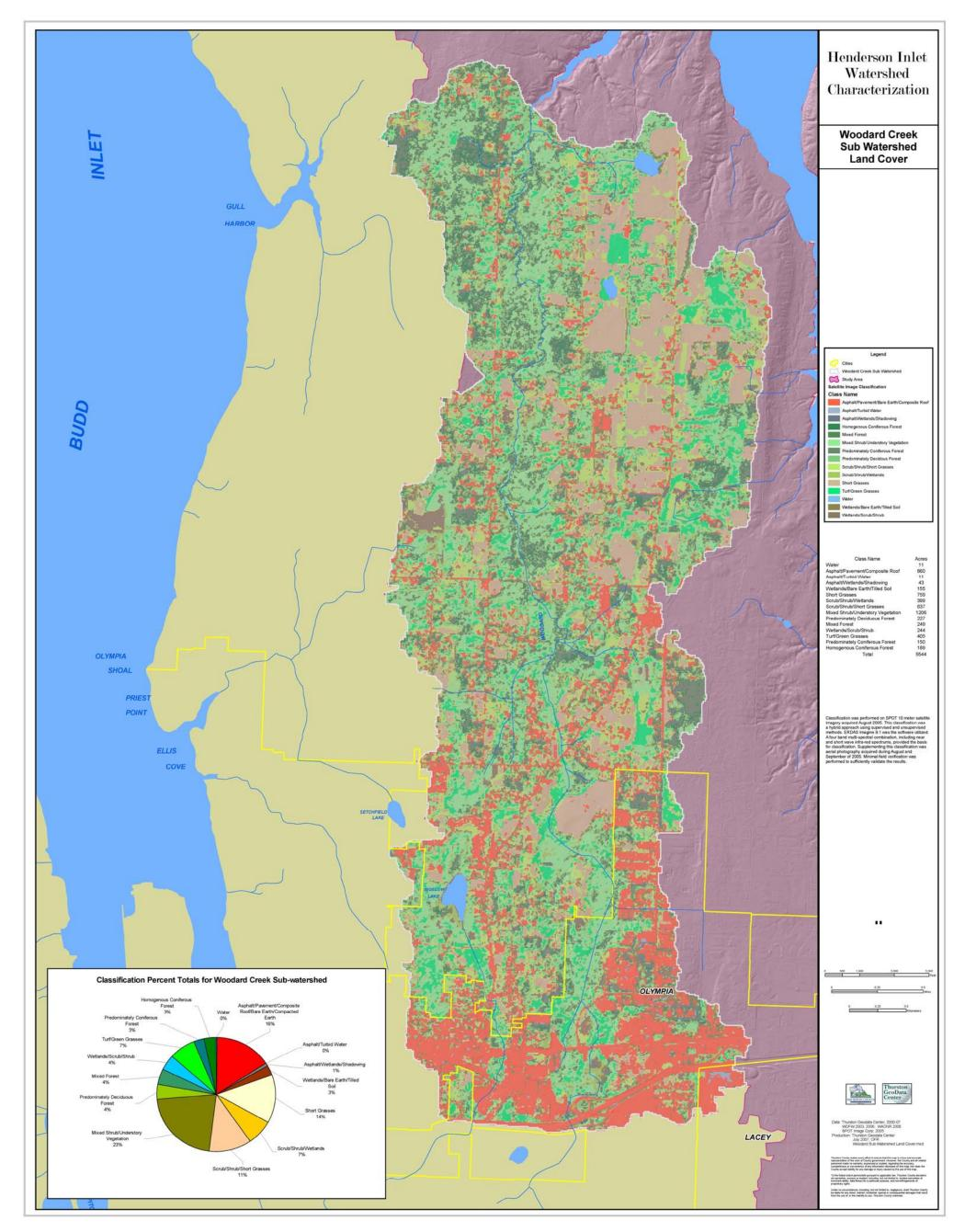


Figure 25 Woodard Creek Sub-watershed Land Cover

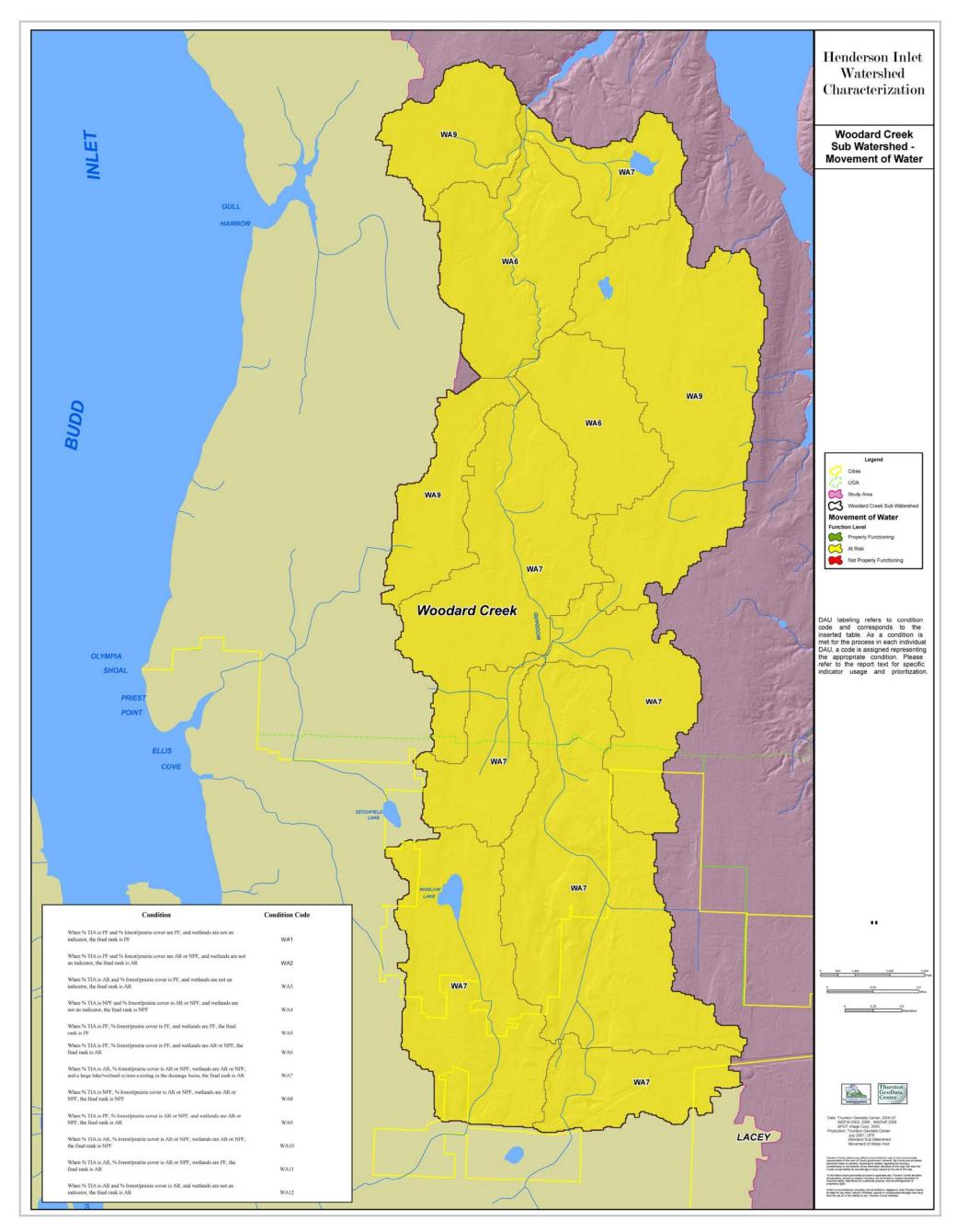


Figure 26 Woodard Creek Sub-watershed Movement of Water

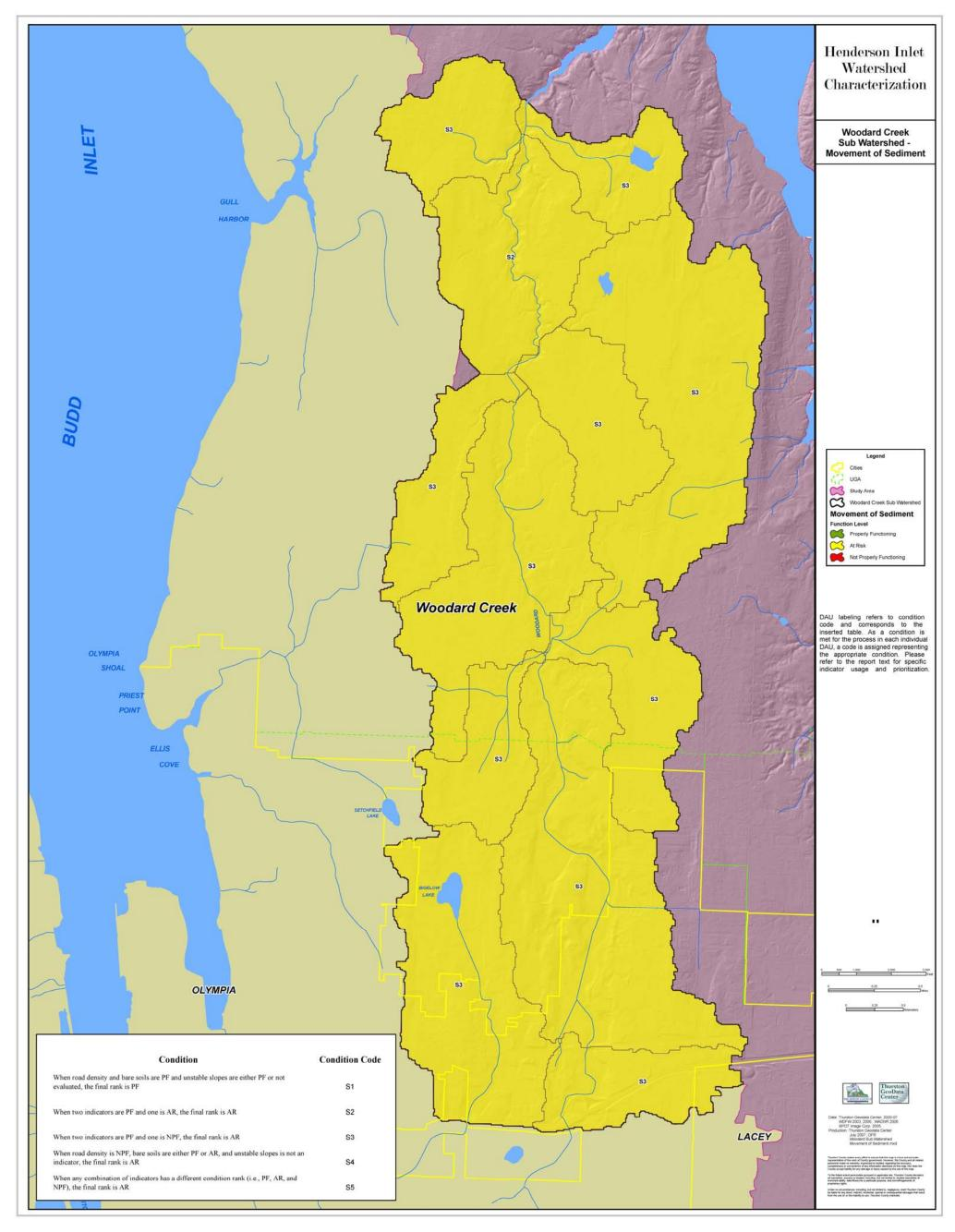


Figure 27 Woodard Creek Sub-watershed Movement of Sediment

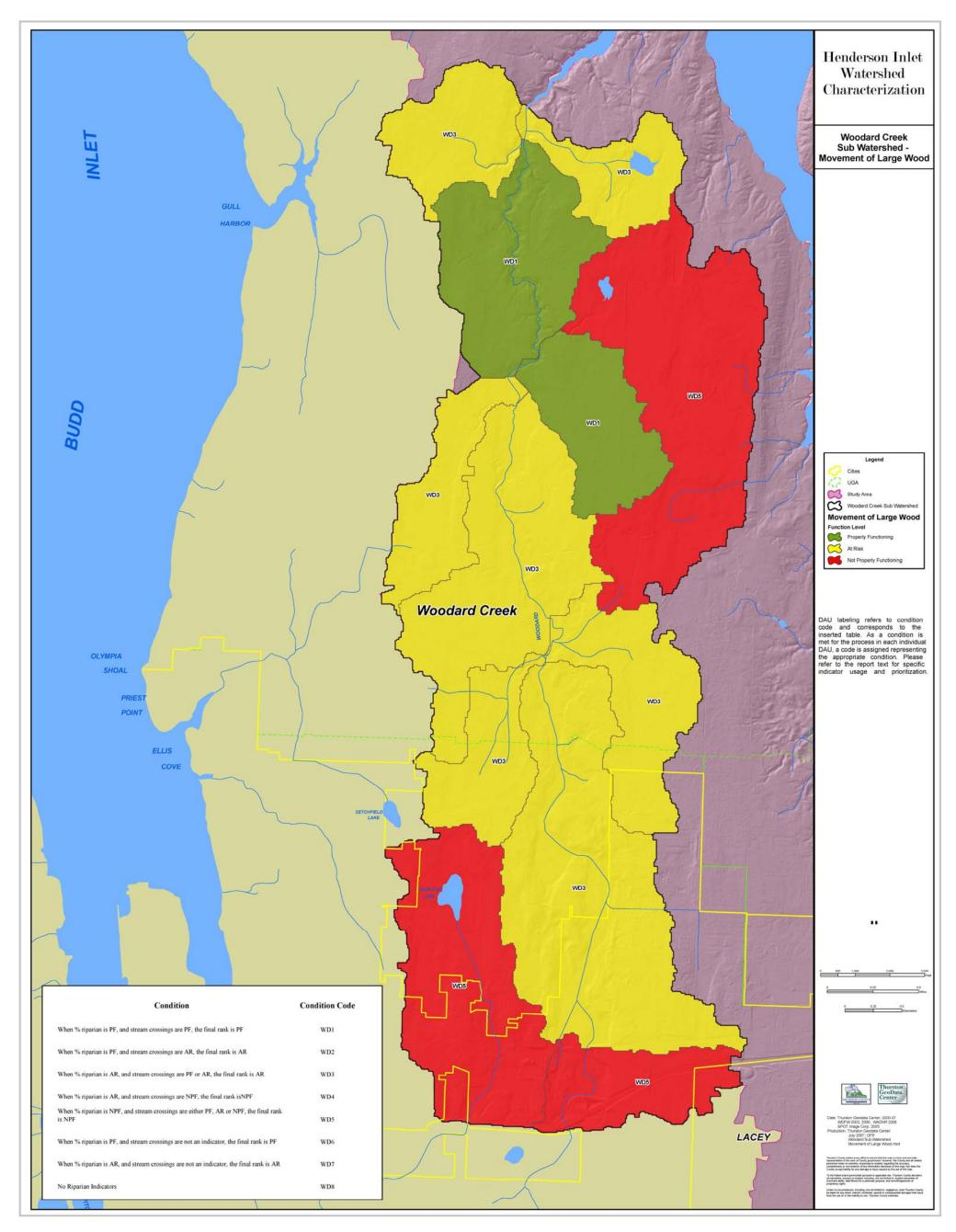


Figure 28 Woodard Creek Sub-watershed Movement of Large Wood

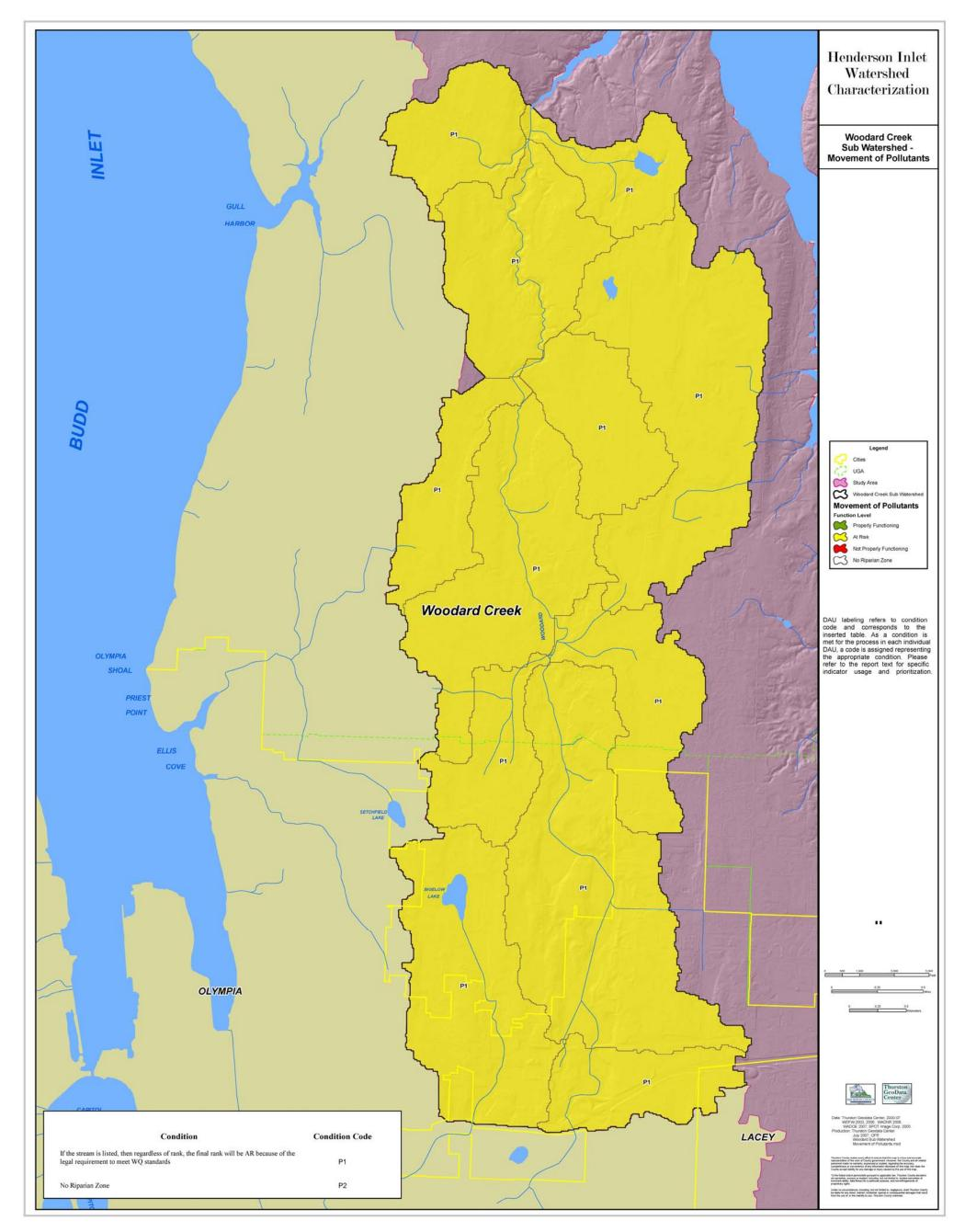


Figure 29 Woodard Creek Sub-watershed Movement of Pollutants

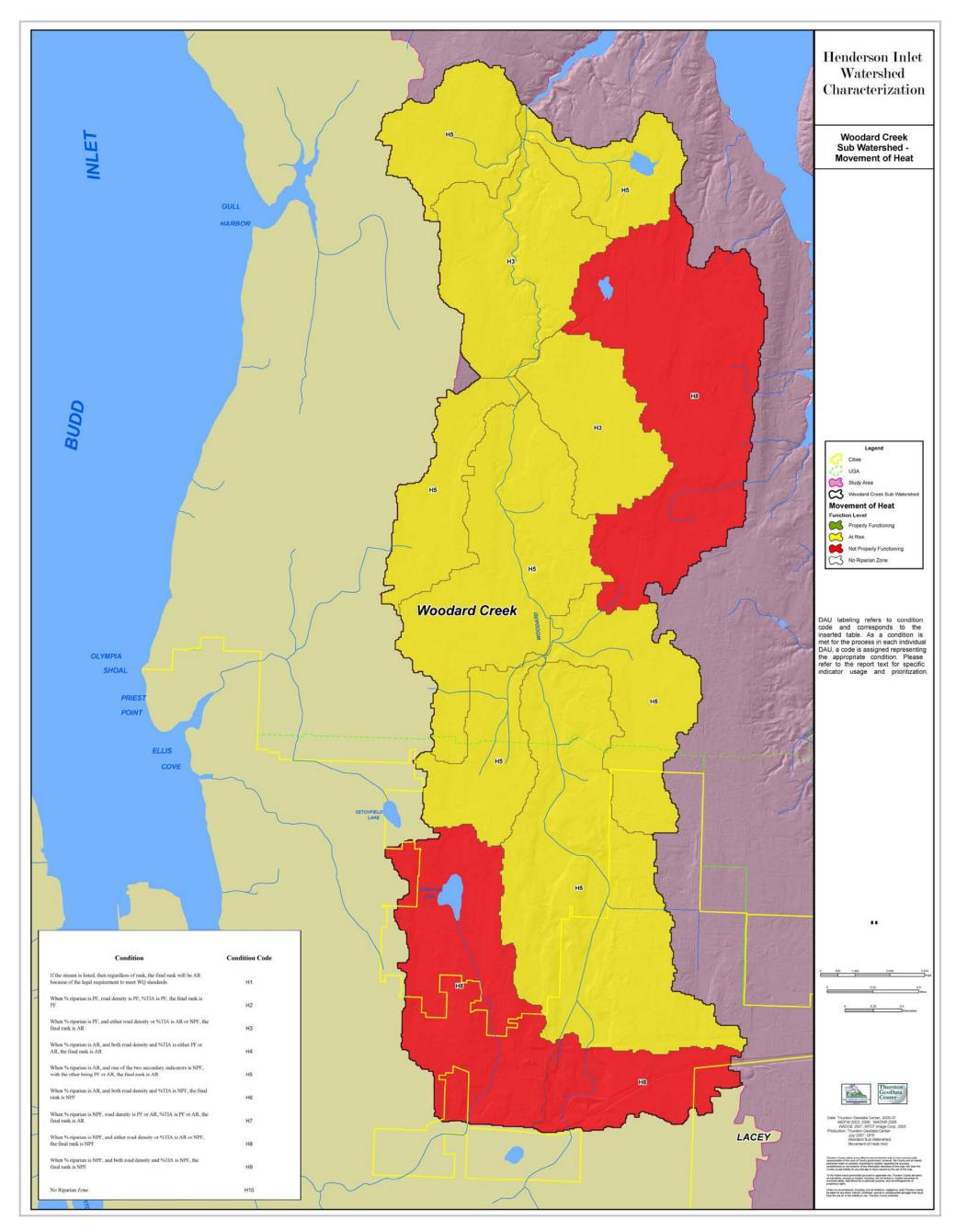


Figure 30 Woodard Creek Sub-watershed Movement of Heat

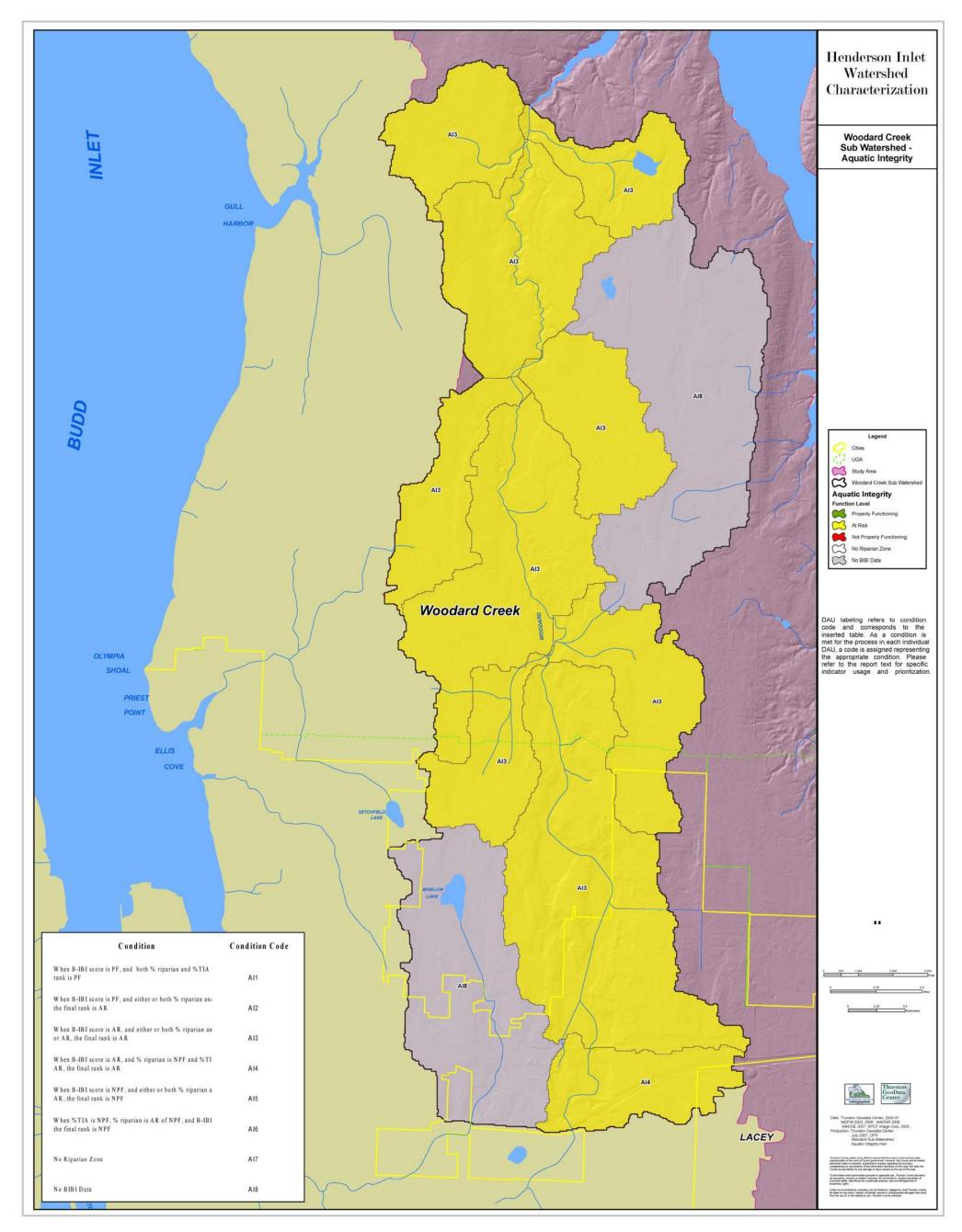


Figure 31 Woodard Creek Sub-watershed Aquatic Integrity

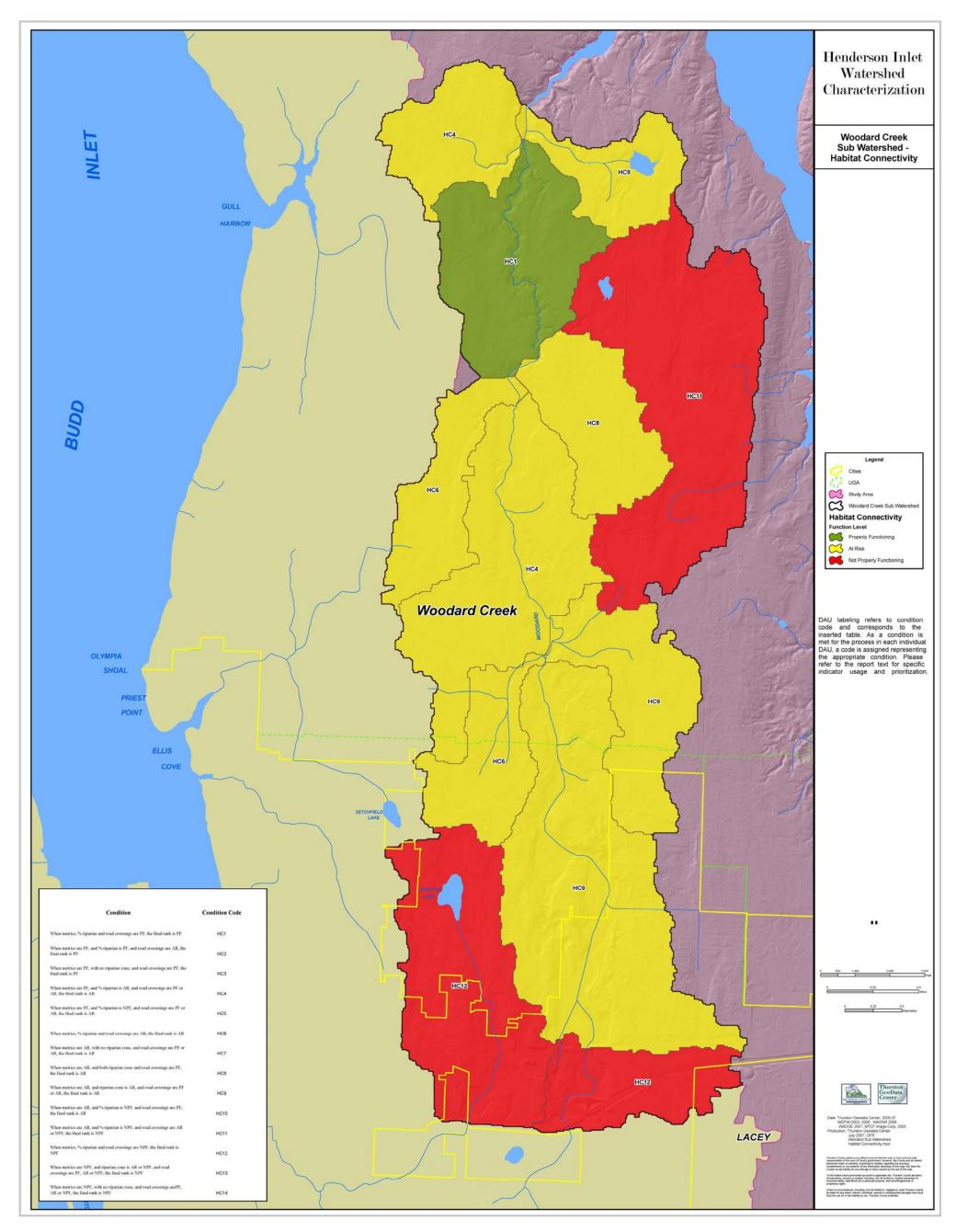


Figure 32 Woodard Creek Sub-watershed Habitat Connectivity

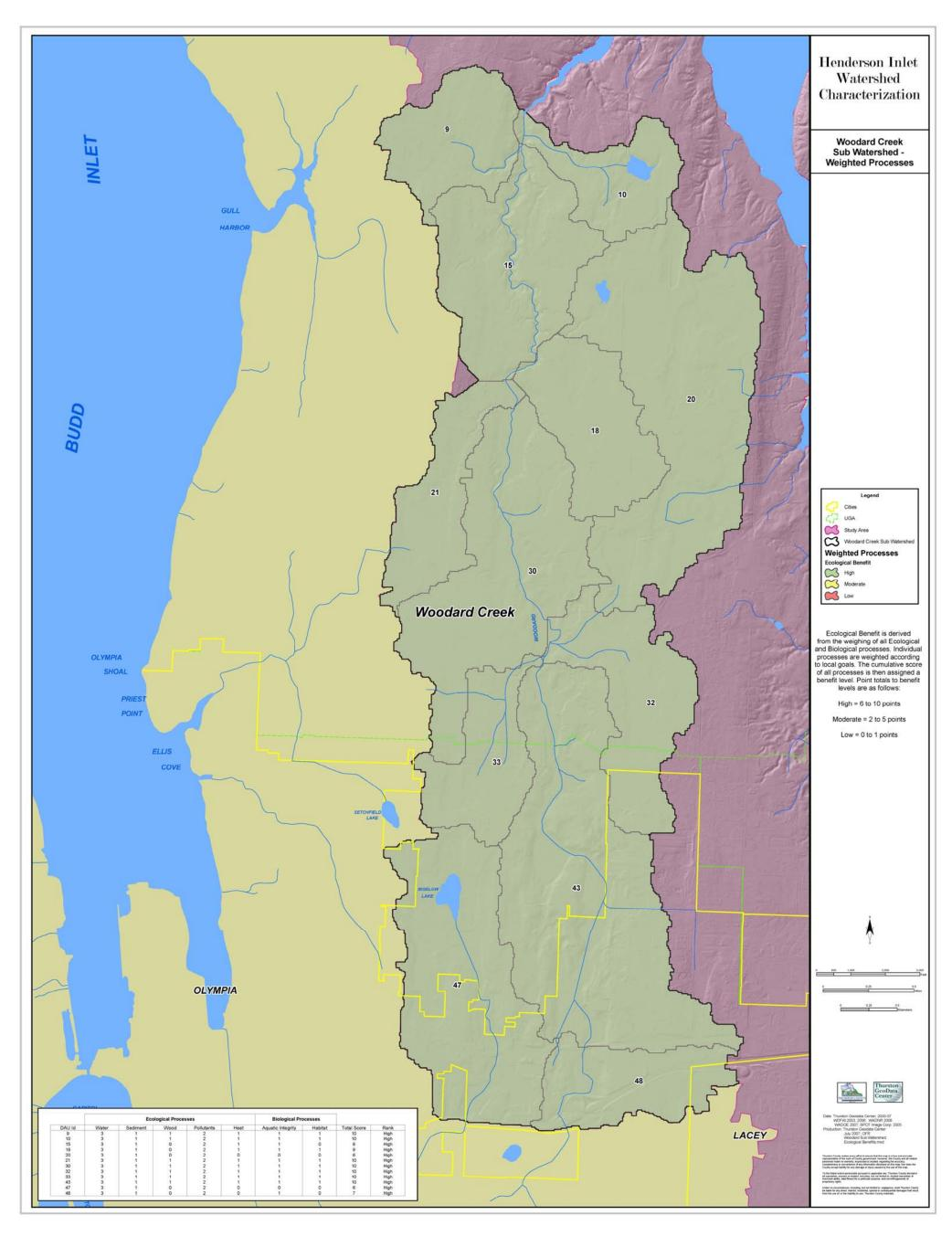


Figure 33 Woodard Creek Sub-watershed Weighted Processes

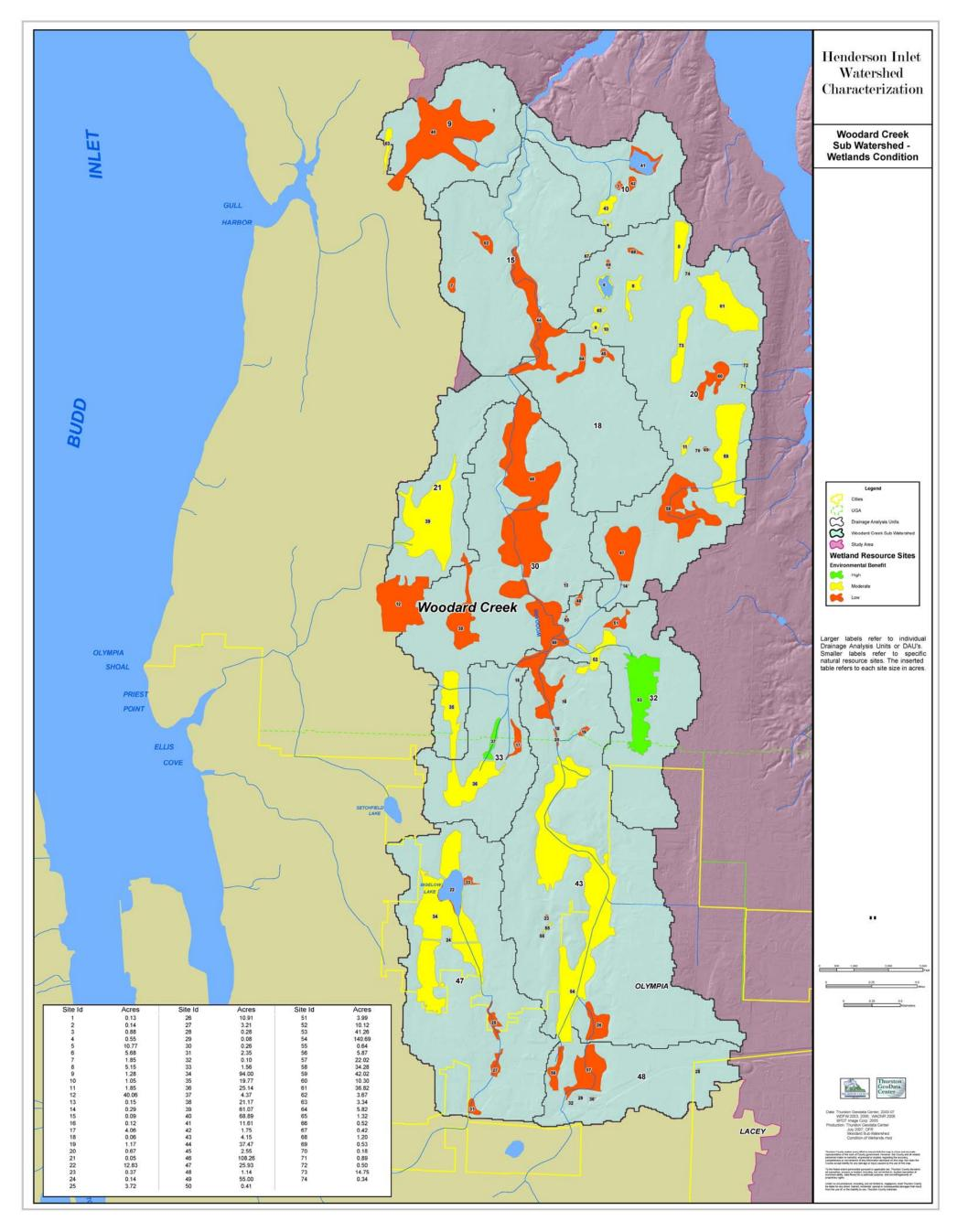


Figure 34 Woodard Creek Sub-watershed Wetlands Condition

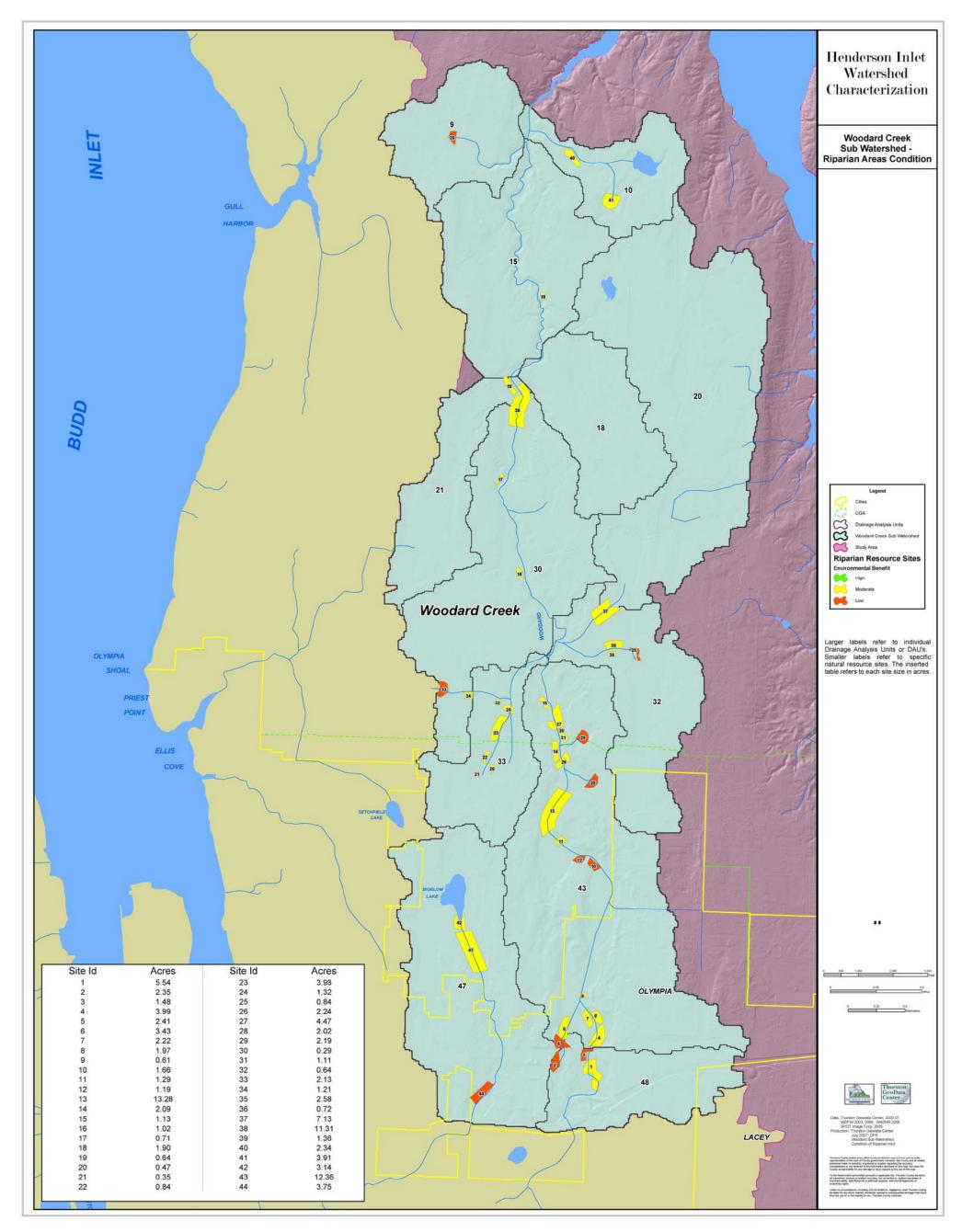


Figure 35 Woodard Creek Sub-Watershed Riparian Areas Condition

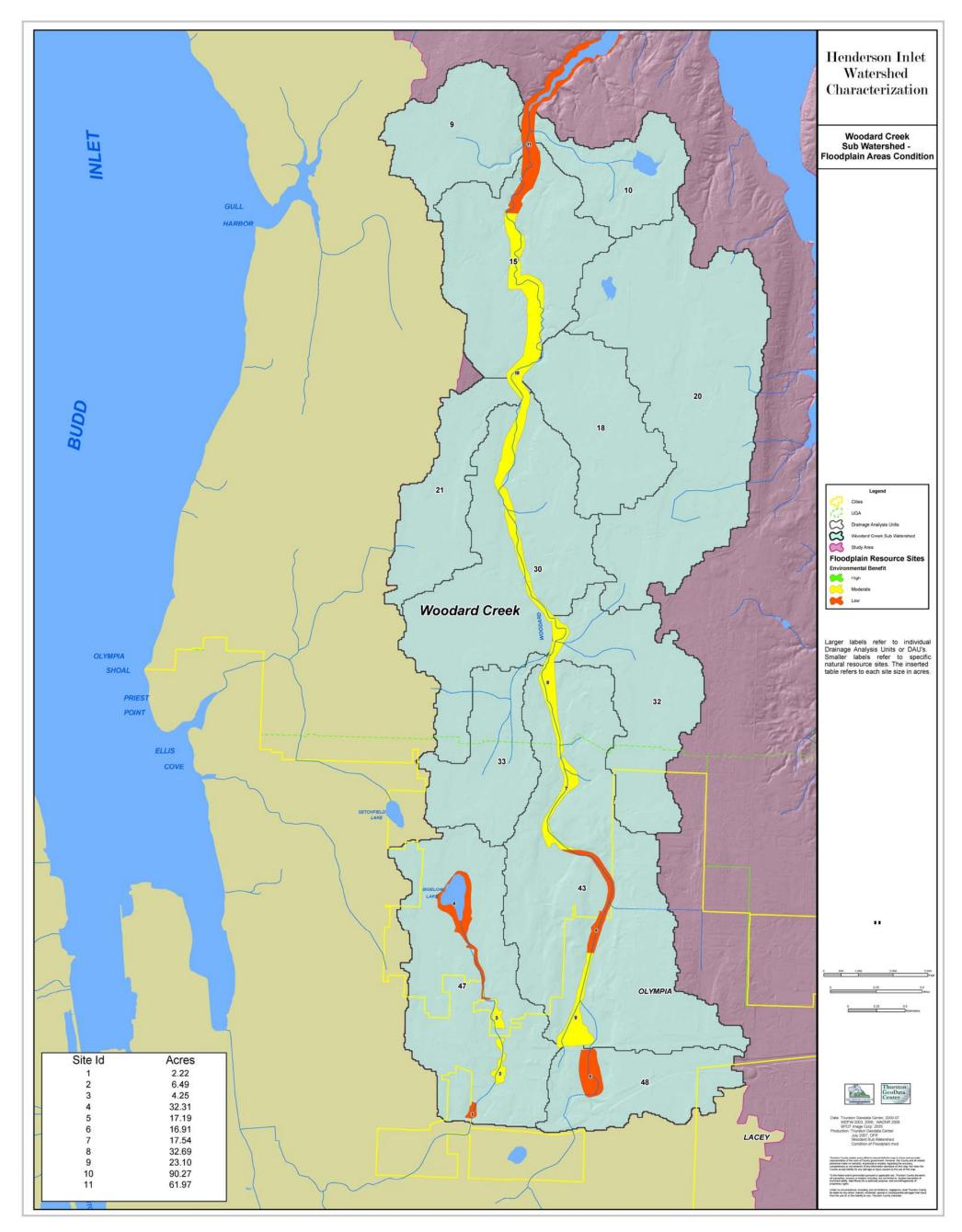


Figure 36 Woodard Creek Sub-watershed Floodplain Areas Condition

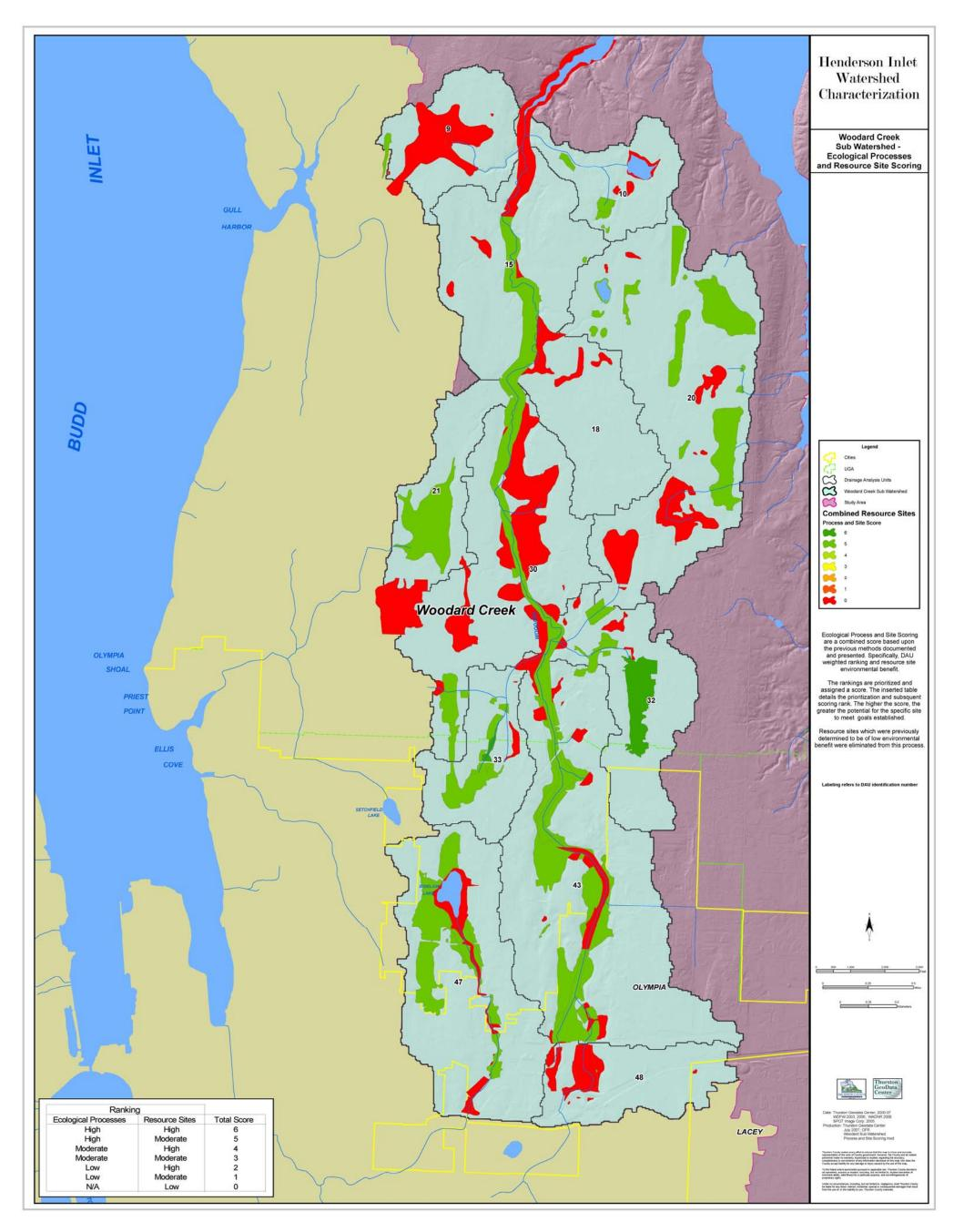


Figure 37 Woodard Creek Sub-watershed Ecological Processes and Resource Site Scoring

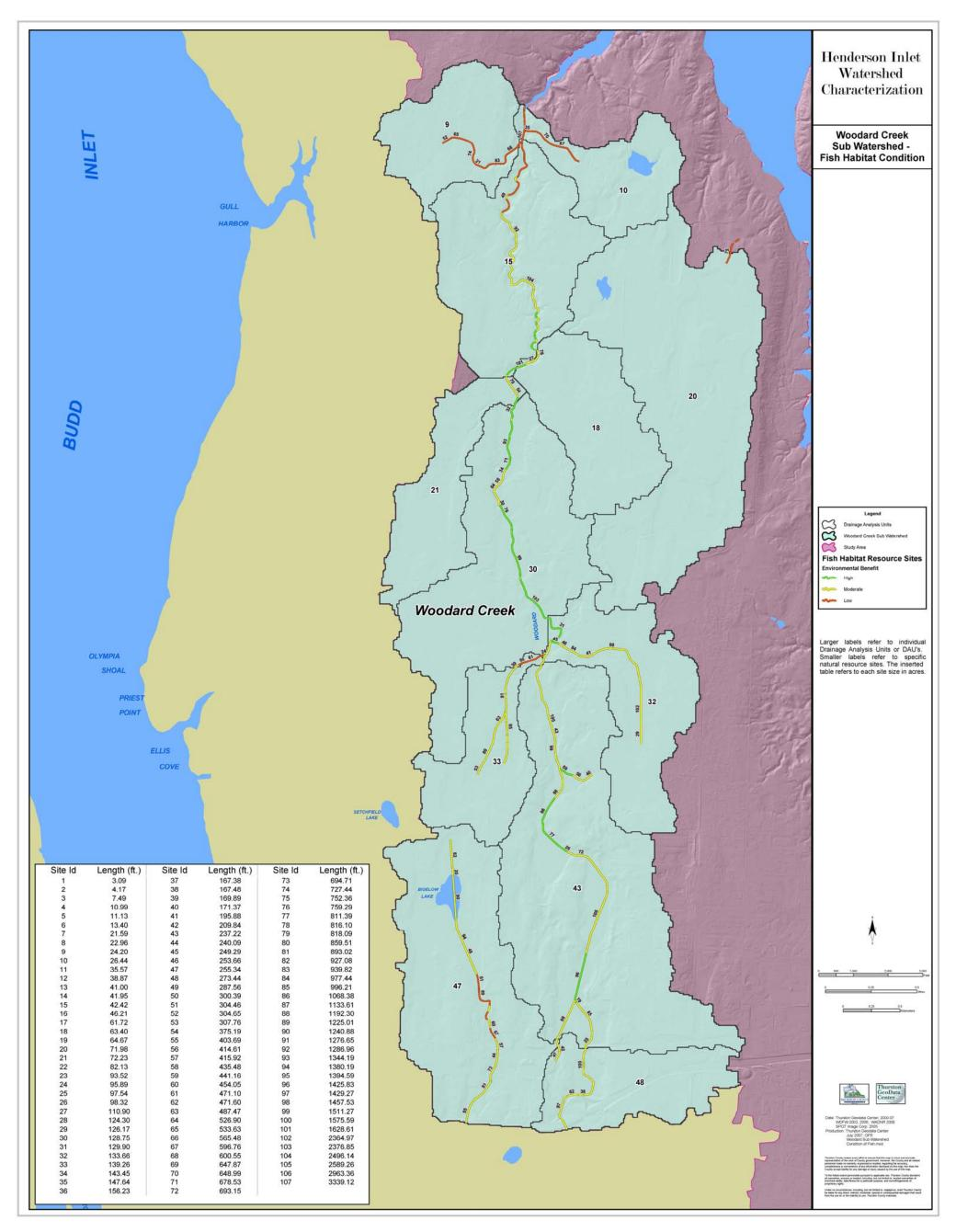


Figure 38 Woodard Creek Sub-watershed Fish Habitat Condition

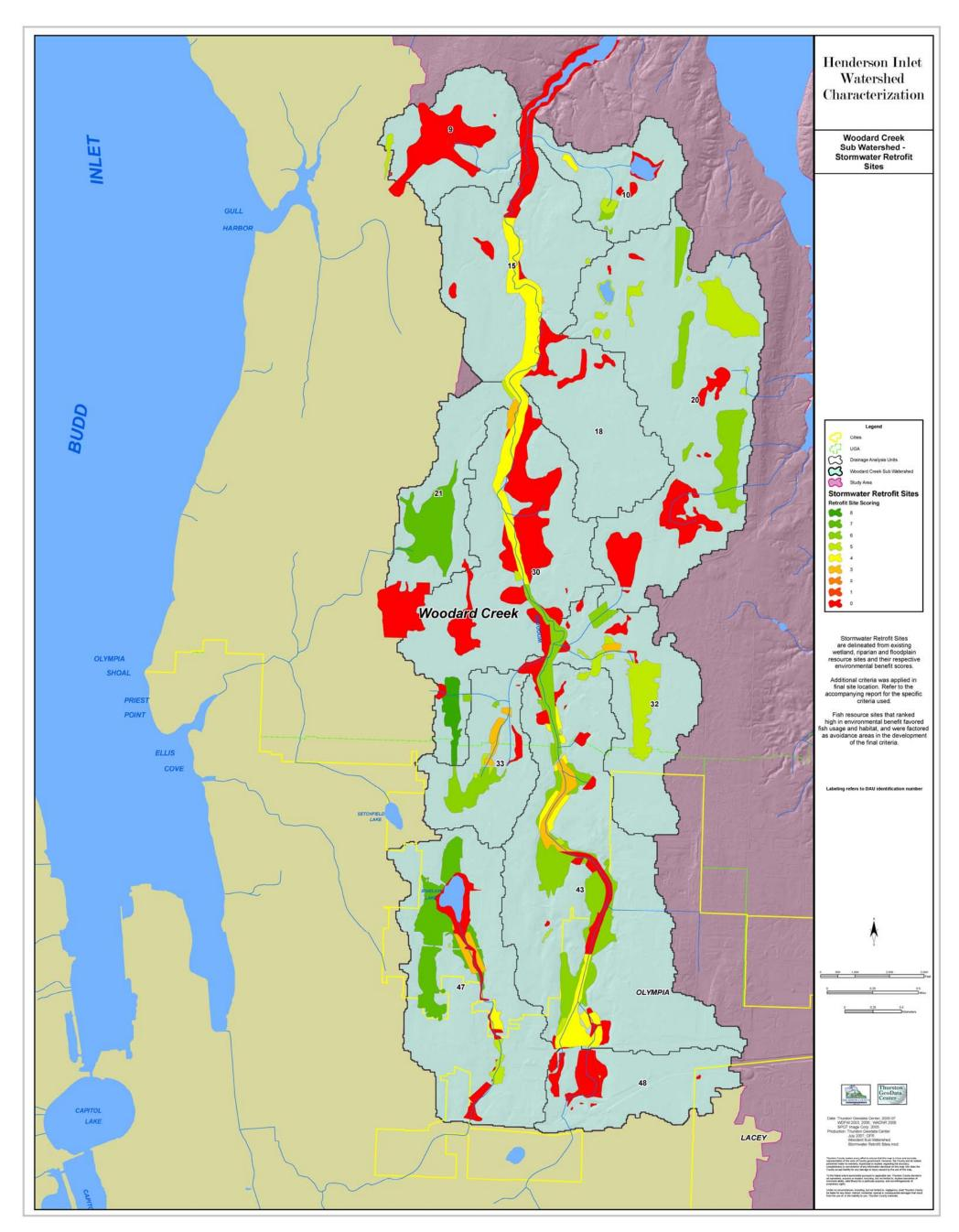


Figure 39 Woodard Creek Sub-watershed Stormwater Retrofit Sites